

# Born digital data; a view from the archive

Olivia Foster, Archaeology Data Service





### The Archaeology Data Service

The aim of the Archaeology Data Service (ADS) is to collect, describe, catalogue, preserve, and provide user support for digital resources that are created as a product of archaeological research.

99

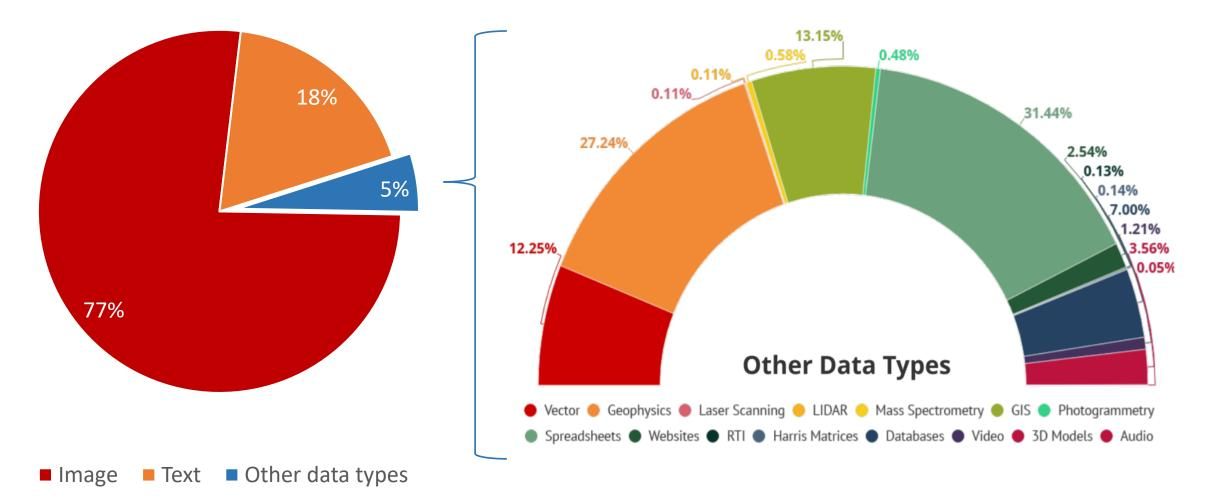


# Born digital data; a view from the archive

- What we see as a digital archive
- Typical deposits and data types
- What does more comprehensive born digital site recording look like?
- How can born digital recording impact data re-use and access?



### The ADS Archive by Data Type









## What does more comprehensive born digital site recording look like?



Oxford Archaeology North (2019) Land off King Edward Street, Ashbourne, Derbyshire. Trial Trenching Evaluation (OASIS ID: oxfordar2-321455) [data-set]. York: Archaeology Data Service [distributor] https://doi.org/10.5284/1052203



(OASIS ID: oxfordar2-321455) Oxford Archaeology North, 2019

Introduction Downloads Metadata Usage Statistics

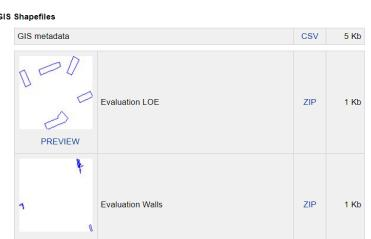
Downloads Reports | Images | GIS | Photogrammetry | Site Records

#### **GIS Shapefiles**

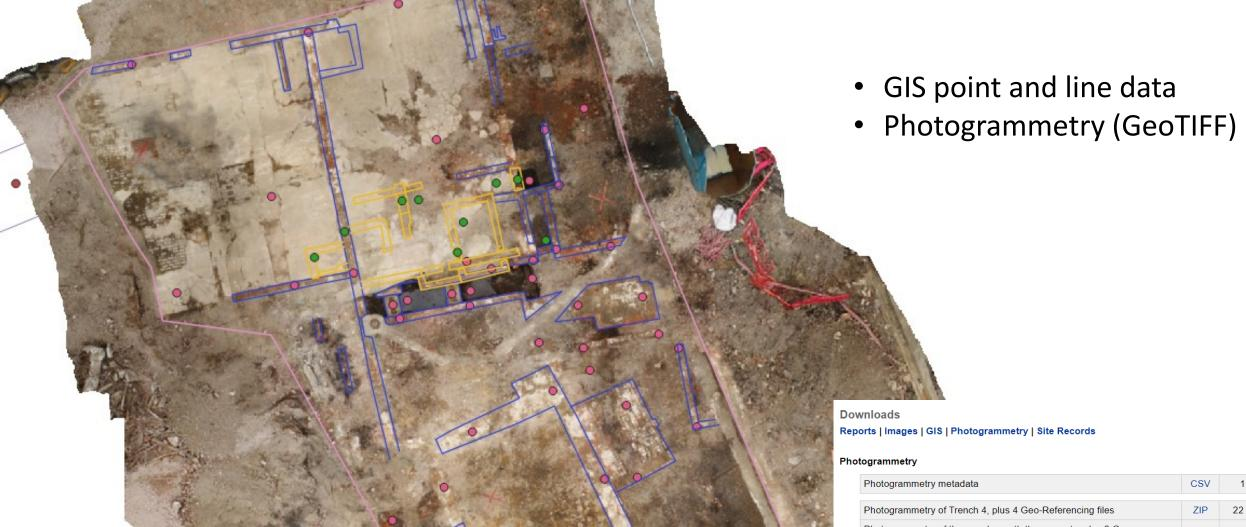
Data copyright © Oxford Archaeology North unless otherwise stated

This work is licensed under the ADS Terms of Use and Access.









Oxford Archaeology North (2019) Land off King Edward Street, Ashbourne, Derbyshire. Trial Trenching Evaluation (OASIS ID: oxfordar2-321455) [data-set]. York: Archaeology Data Service [distributor] <u>https://doi.org/10.5284/1052203</u>

Photogrammetry metadata	CSV	1 Kb
Photogrammetry of Trench 4, plus 4 Geo-Referencing files	ZIP	22 Mb
Photogrammetry of the area beneath the concrete, plus 2 Geo- Referencing files	ZIP	335 Mb
Photogrammetry of whole site, plus 2 Geo-Referencing files	ZIP	521 Mb
Photogrammetry of Trench 2, plus 3 Geo-Referencing files	ZIP	40 Mb
Photogrammetry of Trench 3, plus 4 Geo-Referencing files	ZIP	29 Mb



# Creating born digital data



Land off King Edward Street, Ashbourne, Derbyshire Archaeological Evaluation, Excavation and Watching Brief Report

June 2018 Client: Orion Heritage Ltc Issue No: 2018-19/1923 OA Reference No: L11134 NGR: SK 1797 4647



north

- 2.2.3 All trenches were excavated in a stratigraphic manner. The trenches were located by use of a differential Global Positioning System (dGPS), accurate to within 0.02-0.03m, and altitude information was established with respect to Ordnance Survey Datum.
- 2.2.4 During the excavation phase, aerial photographs were obtained using an Unmanned Aerial Vehicle (UAV; a small remote-controlled helicopter), in order to establish a photogrammetric survey of the site. Control was established for this survey by the placement of survey control targets across the site, located using the GPS. Photogrammetric processing of resulting digital images was undertaken using Agisoft software which provided detailed modelling using the overlaps of the photographs, and created a detailed DTM (Digital Terrain Model) of the site. The photographs were then digitally draped over the model to create an accurate three-dimensional representation of the ground surface. The primary output, however, was an accurate two-dimensional image that was used to provide plan information and generate appropriately scaled drawings.

Dunn, P., Lupton, A. and Tinsley, A. (2018). Land off King Edward Street, Ashbourne, Derbyshire Archaeological Evaluation, Excavation and Watching Brief Report. Lancaster: Oxford Archaeology (North). <u>https://doi.org/10.5284/1052998</u>





Oxford Archaeology North (2019) Land off King Edward Street, Ashbourne, Derbyshire. Trial Trenching Evaluation (OASIS ID: oxfordar2-321455) [data-set]. York: Archaeology Data Service [distributor] <u>https://doi.org/10.5284/1052203</u> GIS point and line data overlayed with photogrammetry

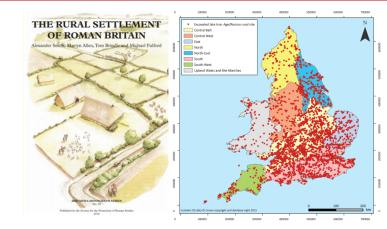
#### Attribute table for levels data

🔇 Walls_Beneath_Concrete_Levels — Features Total: 9, Filtered: 9, Selected: 0 – 🗆 🗙								
/ 🐹 📑 😂 I 🖄 I 💁 🧮 💊 🥊 🏋 🍱 🐥 🔎 I 🕼 🐘 🗶 🗮 I 🚍 🍭								
	EASTING_LO	NORTHING_L	ORTHO_HEIG	POINT_CODE	POINT_ID			
1	418002.660600	346473.093830	118.22	LVL	0099			
2	417993.975370	346472.455050	118.67	LVL	0097			
3	417995.106710	346473.419850	118.62	LVL	0096			
4	417997.265500	346474.579160	118.44	LVL	0095			
5	418001.602800	346475.376430	118.45	LVL	0094			
6	417999.342990	346472.644980	118.58	LVL	0093			
7	417999.566260	346473.777190	117.67	LVL	0092			
8	418000.798610	346475.244920	118.14	LVL	0091			
9	417997.879610	346474.614830	118.11	LVL	0090			
Show All Features								

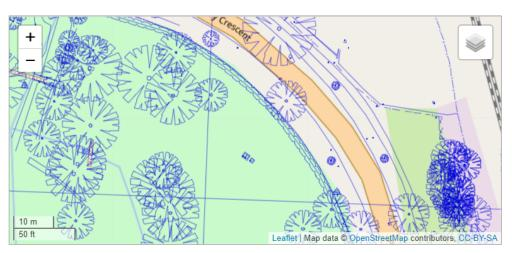


### Re-use and access

- Data interoperability data that speaks to each other
- Big data potential to stick things together
- Ease and efficiency of re-use
- Machine readable data
  - Data mining
  - Queryable
  - Accessibility



Martyn Allen, Nathan Blick, Tom Brindle, Tim Evans, Michael Fulford, Neil Holbrook, Lisa Lodwick, Julian D Richards, Alex Smith (2018) The Rural Settlement of Roman Britain: an online resource [data-set]. York: Archaeology Data Service [distributor] <u>https://doi.org/10.5284/1030449</u>

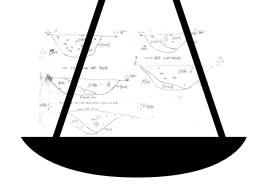


Museum of London Archaeology (2019) The Prittlewell princely burial: excavations at Priory Crescent, Southend-on-Sea, Essex 2003 [data-set]. York: Archaeology Data Service [distributor] <u>https://doi.org/10.5284/1050095</u>



Is comprehensive born digital recording always necessary?





Data Standards?

Metadata standards?



Illustration credit: Ainsley Seago.



## Thank you

Archaeology Data Service / Digital Antiquity Guides to Good Practice: <u>https://guides.archaeologydataservice.ac.uk/g2gp/Main</u>